







0 0.1 0.2 Miles

1417 Lighthouse Rd, Bay View





Point Prim, jutting out into the Bay of Fundy at the mouth of the Digby Gut offers spectacular views of the sea and shore.

Starting at the roomy gravelled parking lot, 200 metres of crusher dust trail lead to viewing points, benches, picnic tables and offer access to the rocky

You'll see crashing surf; lots of birds and other wildlife; you can watch fishing boats coming, going and hauling lobster traps and see the Fundy Rose ferry to New Brunswick steaming in and out of Digby Gut.

Seals regularly hang out here, occasionally porpoise swim by and, if you're really lucky, whales will put on a show you can watch from shore. Point Prim is also just a great place to sit and relax and enjoy the refreshing

sea breezes and listen to the waves.

The grounds around the lighthouse include a small park with a roomy parking lot, short trails leading to the best vantage points, interpretation signs, picnic table and benches.



Van Tassel Lake Trails



The Van Tassel Lake Trails are situated on 550 acres of woodlands belonging to the Town of Digby, part of the Van Tassel Lake Watershed Area.

The town's gravel parking lot at 859 Culloden Road in Mount Pleasant serves as a convenient trailhead complete with a map of and information about the The trail network consists of a combination of the town's access roads and

wilderness walking trails. The wide gravelled access roads, open for walking and cycling only, lead to the bigger Van Tassel Lake, a smaller reservoir and dam downhill from the main lake, as well as to wind turbines operated by the Municipality of the District of Digby. The association of volunteers has also cleared and marked 6 km of hiking

trails, including 2.8 km of single track hiking trail around the lake. The trail system also includes a 1 km spur leading to a look off with a view of nearby woodlands and through a gap in the hills to Conway, Smith's Cove and Marshalltown. Another 900 m spur loop leads to the Cascades, where a small stream tumbles over exposed basalt rock.



Digby Pines Trail

at the back of their property. All are welcome to make use of these needlecovered trails; all they ask is that you please respect their grounds. You can walk to a nice little look-off point overlooking the Annapolis Basin, or follow the trail along the exercise stations and get a great outdoor workout



Admiral's Walk Water Street, Digby



The Admiral's Walk stretches along the waterfront in Digby with beautiful views of the busy wharf and our colourful scallop fleet – not to mention the fiery sunrises over the Annapolis Basin. Various memorials and plaques give a glimpse into the area's Maritime history. This is an ideal place to observe the difference 6 hours can make in the height of the tide. Or take a postcard worthy picture of you and your family beside Digby's downtown lighthouse.



Bear River Gulch

River Road, Bear River

Find peace and quiet on this beautiful walk along the East Branch of the Bear River on a mostly abandoned and unmaintained service road. The 3km trail passes through various forest habitat and leads to the first dam on the East Branch.



Post Office

Cherry Brook Trail 1276 River Road, Bear River



With a trailhead in downtown Bear River across from the firehall, this short trail quickly transports you into a deep and wild ravine. Escape the summer heat under the canopy of tall maples and ash on this shady streamside path – a secret sanctuary hidden in the middle of the village.



Acacia Valley Trails



of logging roads on neighbouring Crown lands.

The Acacia Valley Trails offer a mix of woodland trails, less than 10km from Digby, with a little something for everyone: wheelchair accessible trails, single track walking paths and an ATV bridge connecting to miles and miles

Wheel chair accessible on Aunt Sarah's Brook: 600 metres of wide level trail with a crusher dust surface and wooden platforms for viewing and even fishing the brook.

Single track wilderness trails: a network of single track trail follow small brooks, connecting to pools and stillwaters, and also cross drumlins and meadows. One passes through a stand of old birch and maples - some of them close to 150 or 200 years old. Picnic Rock, a large granite boulder, offers shelter and benches for taking a break. Tupper's Deadwater is a beautiful spot to sit and watch wildlife around the stream.

Crown logging roads on Pine Brook Lot: the Acacia Valley Trails connect to trails on Crown Land via the ATV bridge over Aunt Sarah's Brook and for hikers and skiers via the Hardwood Ridge Trail. The Pine Brook lot trails link to the Rifle Range on Sissiboo Road and also to Ellison Lake.



Digby Railbed Trail

Digby, Smith's Cove, Weymouth and points between



The Digby Railbed Trail offers 40 km of wide gravel trail connecting Smith's Cove, Digby and Weymouth. Heading east out of Digby, it's 11km with great views of the Annapolis Basin and Digby Gut to the Bear River Lighthouse, where the trail ends.

Heading west out of Digby, it's 30 km to Weymouth mostly through woods and meadows. In Weymouth, hikers, cyclists and ATVs can cross through the village of Weymouth to the start of the Sentier de Clare Trail which runs all the way to Yarmouth.



Sissiboo Story Book Trail



Once upon a time, the whole family enjoyed a walk in the park!

The Story Book Trail is a linear park in the Village of Weymouth with 500 metres of wide, level and well-groomed trail leading to a scenic look off above the Sissiboo River. The trail presents stories of the area's five founding cultures on interpretive

panels reminiscent of open story books. There are five "story books" sharing tales of the Mi'kmaq, the Black Loyalists, the United Empire Loyalists, the New France Settlers and the Acadians.

Further park amenities include play and exercise equipment, benches, picnic tables and a gazebo overlooking the river. The trail is lined with wide grassy areas and woods offering space with or without shade to run and play, picnic

Parking is available at the trailhead just off Hwy 1, which serves as Weymouth's main street. The village boasts several restaurants, grocery stores, a hardware store and more shops, a gas bar, a library, liquor store, post office and Sissiboo Landing, a cultural interpretative centre with cultural and tourist information and local arts and crafts.



Gulliver's Cove Trails

703 Gullivers Cove Rd, Gulliver's Cove



The Gulliver's Cove trails offers a series of stunning views of the Bay of Fundy and surrounding woodlands. The growing network has a trail for every fitness level and degree of hiking ambition; from gentle seaside rambles to strenuous hilly climbing and woods walking.

The Gulliver's Cove High Cliffs trail is a short (800-metre) stroll through fields and small woods. The rest area at the end has benches and a picnic table offering a fantastic view of the 80-metre cliffs where peregrine falcons nest in season. Offshore from here, lobster and scallop boats are often going back and forth, and gannets can be observed diving after a meal. Seals are frequent visitors and the sharp eyed might see porpoise swimming by.

The rest of the trail system is atop the hills above. Walking up the steep gravel road from the main road is a bit of work out but the views are incredible.

The Gulliver's Head Loop passes the Peregrine Roost look off with stunning views of the cove and the wild coast of Digby Neck.

The trail continues down to sea level and out to Gulliver's Head where you will feel like you're in the middle of the Bay of Fundy.

Another set of cliff top look offs offer more views out to sea, down into Gooseberry Cove and west along the Digby Neck shore.



Thanks to Jonathan Riley, Greg Turner, Greg Mosher, Martha Bostwick, Monica Lloyd, Heinz-Günther Sussdorf, Rick Jacques, the Digby Area Tourism Association and the Municipality of the District of Digby for their support Produced as a portion of the requirements of the Geographic Sciences Program at the Centre of Geographic

Sciences, NSCC, Lawrencetown, Nova Scotia. This product is for informational purposes only and may not be complete or accurate. Use at your own risk.



www.digbytrails.ca

Boar's Head Light and Trails

It is a wild place of bare rock and twisted spruce trees battered by wind

and weather from all points of the compass. Below the headland, tides rush

through Petite Passage colliding with the Fundy currents, forming a large

echoed in the steady flow of visitors from away seeking lungfuls of salt air

With a little exploring just off the main road to the lighthouse, the more

These are great vantage points for watching for whales, seals, and migratory

The Municipality looks after about 10 acres of land with 180 metres of

From a rough parking spot by the old quarry, it's a 700 m walk on a rocky trail

How is it balanced there? 20 tonnes or more of volcanic rock balanced

The 1.7 km Balancing Rock Trail leads visitors from the parking lot, just

off Highway 217 outside Tiverton, through woods and bog to the southern

At the end of the trail, a series of 253 wooden steps provide access to a

Along the trail, learn about the unique flora and fauna of the area including

cliffside viewing platform overlooking the 20-foot high finger of basalt.

precariously on a ledge above the waves of St. Mary's Bay.

Skunk Cabbage and the carnivorous Sundew plants.

shore of Long Island.

adventurous can visit a series of panoramic look offs with spectacular views.

and the rugged beauty of the Digby Neck and Islands seascapes.

Bear Cove

sit and watch the seabirds or sunset or simply daydream.

down to the shore. Watch for hidden folk art along the road.

Balancing Rock Trail

chaotic mess of waves.

(\$) (\$ (\$) (\$) (\$) (\$) (\$) (\$)

Boar's Head Road. Tiverton

Central Grove Trail



A beautiful forest trail leading to a viewing platform on the rocky Bay of Fundy coastline.

The trail starts in the north western corner of the picnic park and meanders 600m through a mixed forest with basalt outcrops and beautiful wildflowers in season. The trail provides access to the picturesque Bay of Fundy coastline for hiking, beachcombing and watching marine life.

Seals can often be seen here and whales in season.

The trail is well-groomed single track with some roots and rocks and some wet sections. It is a gentle downhill to the shore and you'll notice the incline a bit more as you head back up. Allow 20 minutes for the stroll through this beautiful Long Island woodscape.

The picnic park has parking areas and picnic tables scattered through open fields and pit toilets are open in season.

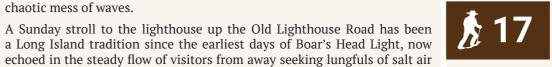


A short grassy trail over the ridge offering great views of Freeport and more spectacularly, the Bay of Fundy, Grand Passage and the north end of Brier The 1.3-km long trail leads right over to the shore of the Bay of Fundy

and connects to trails that follow the shore to Beautiful Cove and also The wide grassy trail narrows and twists its way down the hill to the shore.

Along the way, there are wooden viewing platforms, benches, bridges and stairways to make the walking easier. Boar's Head juts out into the Bay of Fundy at the northeastern end of Long It might take 20 minutes to take in the views from the viewing platforms Island – you can see the lighthouse as you're lining up for the crossing from or you could easily use an hour to walk to the shore and head east into

Washroom facilities are available at the museum from June to mid-



Beautiful Cove.

Seal Cove Trail



This traditional coastal path is unmaintained, twisty and sometimes wet in places but worth the short walk. Explore the wild "backside" of the Island, where, if you're observant (and ideally using binoculars), you can spy whale spouts (pro tip: look near the whale watch boats). A more sure sighting though are the seals that congregate at low tide on the rocks in the cove named for them – they also can be seen playing in the surf at high tide.

The trail is lined with wild rose bushes and many other beautiful wildflowers including a wide variety or orchids.



Brier Island Coastal Trail



and wide open beach within the Nature Conservancy of Canada's Brier Island Nature Reserve. One end of the trail starts at the picturesque red and white striped Western

Light at Western Point – aptly named when you consider it the most westerly point of land in Nova Scotia. The trail offers spectacular coastal scenery, lots of wildflowers and fantastic

bird watching in season. Seals are a regular sight along this shore and whales can often be seen spouting in the distance. The beach at Little Pond Cove is pebbly rock and Big Pond Cove is fine white

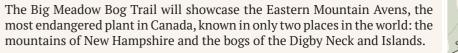
The NCC established the Brier Island Nature Reserve in 1988 and in total protects 1,200 acres (485 hectares) along the western side of Brier Island.

NCC and local groups hold regular beach cleanups to keep the reserve clean of marine debris that might harm shorebirds.



birds have been recorded here.

Big Meadow Bog Trail 197 Water Street, Westport



The volunteer committee has about 600m of trail currently open through the salt marsh to freshwater ponds. Development plans include more boardwalks passing through the middle of this unique 60-hectare wetland - the trail's boardwalks, smooth gravelled paths, and platforms will allow visitors an up-close view of a part of the island normally difficult to reach and sensitive to unrestricted trampling.

The trailhead and parking lot for the Big Meadow Bog are conveniently located on Water Street in Westport, just south of the main shops and services, with a great view in all directions – the harbour and Grand Passage on one side, and the Big Meadow Bog on the other.



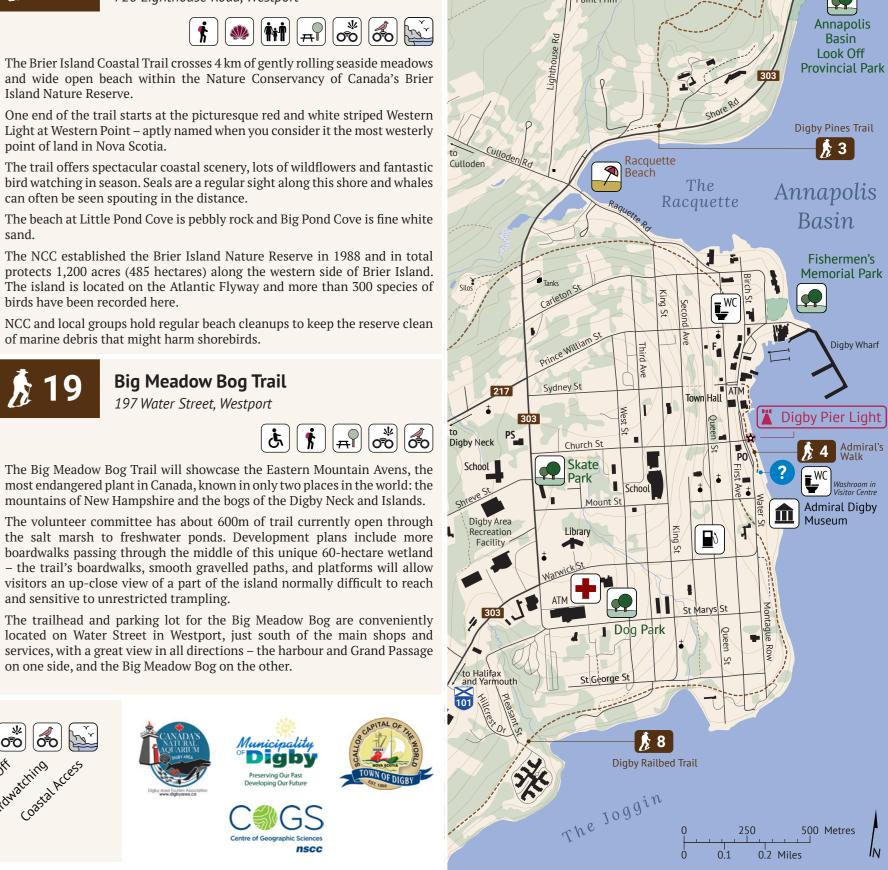




Digby Area

Lighthouses

Trails,







Western Light on Brier Island

Town of Digby